# **REAL TIME APPLICATION OF TOMION MODEL**

# ORUS, R.\*, HERNANDEZ-PAJARES, M.\*, JUAN, J.M.\*, SANZ, J.\*, ARAGON, A.\* AND GARCIA-RIGO, A.\*

\*Research group of Astronomy and Geomatics (gAGE/UPC) Universitat Politcnica de Catalunya (UPC) Campus Nord UPC, 08034 Barcelona, Spain

Key words: Ionosphere, Tomography, Improved Abel inversion, Real Time ionosphere.

**Abstract.** The summary of TOMION model for ionospheric determination from GPS data and its application to real time is presented.

### 1 INTRODUCTION

Since the first development of the TOMION (TOmographic Model of the IONosphere), in 1995, gAGE/UPC has been improving the performance and reliability of this technique. The TOMION kernel relies on the computation of the ionospheric electron density by means of using a 4D model of the ionosphere. At the beginning the technique was mainly focused to ionospheric determination from a single or few stations using a 2-layer tomographic approach, see [4] and [8]. Further developments lead to the use of TOMION as a global ionospheric scanner, see [6], allowing the use of TOMION to produce Global Ionospheric Maps (GIMs) for the International GNSS Service (IGS) jointly with CODE (University of Bern), EMR (Energy mines and Resources, NRCAN), ESA (European Space Agency) and JPL (Jet Propulsion Laboratory) since 1st June 1998. In parallel to this activity, the TOMION capabilities were increased, and the use of more than 2 layers was a natural extension of the model, see [4]. However, other approaches were introduced, and as a result of that effort the Improved Abel technique, for electron density profile retrieving were developed, see [7]. This technique was based on the separability hypothesis, which overtook the limitations of the spherical hypothesis for electron density retrieval.

In the last years, the TOMION has been improved in all the mentioned fields by gAGE/UPC. This includes the development of the improved Abel inversion and assimilation techniques using ionosonde data; see [2] and [1], the improvement of the Global Ionospheric interpolation by means of Kriging technique, see [9] and more recently the inclusion of prediction capability to 2 days ahead, see [3]. Along with these techniques, the capacity of the gAGE/UPC to verify and test the new improvements has been highly increased, developing techniques from GNSS data itself to using external data, such as altimeter, ionosondes and Langmiur probe.

Therefore, the natural step forward for the TOMION grow was to add real time capability for ionospheric determination. In this sense, the use of the IGS Real Time network, jointly with the BKG caster software, opens the possibility to merge all the know-how to develop a real time open product of the ionosphere for the scientific community.

## 2 IMPROVED TOMION APPLICATIONS

#### 2.1 Testing the ionospheric products of TOMION

Since 1998 the gAGE/UPC is participating in the IGS ionospheric working group as a computation and analysis centre. The use of different algorithms to test the GIMs has become a routine task inside the working group. These tests are generally done with altimeter data (TOPEX, JASON and ENVISAT missions) and with the GPS data itself, using the so-called self-consitency test developed in gAGE/UPC, see [10]. However, in order to test the different capabilities of the TOMION, for instance the electron density profiles, other approaches to compute the goodness of the method have been used. Thus, since the TOMION only gives electron density profiles in the region where an occultation happens, the concept of collocation of the electron density profile has to be used in order to test key parameters of the ionosphere that can be obtained from the electron density profiles, see Figure 1. In this sense, with the use of the separability hypothesis the extension of the tests is limited to the neighborhood (few thousands of km) of the reference data.

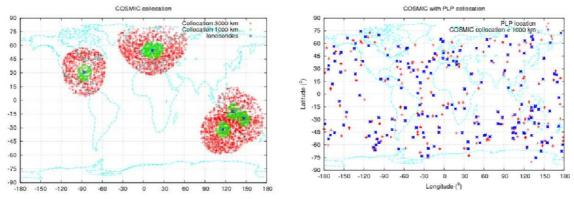
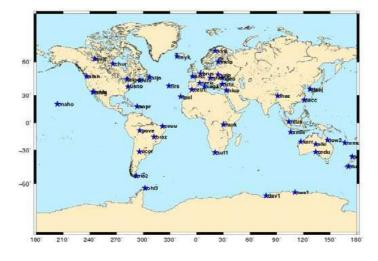


Figure 1: Collocated data for FORMOSAT-3/COSMIC satellites for testing with ionosonde (left panel) and PLP data (right panel) for the year 2006.

#### 2.2 Real Time Ionosphere

The real time streams, containing the permanent GPS receiver measurements, are gathered from the IGS and EUREF Real time networks with the use of the BKG Ntrip Client software of the Federal Agency for Cartography and Geodesy (BKG) (http://www.bkg.bund.de). In this sense, for this first prototype the streams of about 50 stations worldwide distributed, see Figure 2, are gathered in order to compute the 2-layer voxel model of the



ionospheric electron content, with a resolution of  $7^{\circ}x6^{\circ}$  in local time and latitude.

Figure 2: Map of the real time IGS GPS streams used for ionospheric determination.

After the data have been processed the first coarse ionospheric map is computed, and then the UPC predicted GIM is used in order to get the residuals where the TOMION voxels have been computed, see Figure 3.

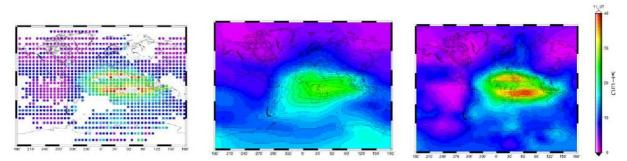


Figure 3: TEC maps for 11 UT of the doy 34 of year 2010. (Left panel) Real time integrated voxel determination, (Middle panel) UPC prediction and (right panel) Kriging based global TEC maps.

Afterwards, the kriging technique will be used in order to derive the final GIM at 5x2.5 in longitude and latitude by means of using the above mentioned residuals, see Figure 3.

In this work the new Real time GIM will be presented along with the new improved capabilities of the TOMION with its performances improvements, specially in real time scenarios.

### REFERENCES

[1] A. Aragon-Angel, M. Hernandez-Pajares, J.M. Juan and J. Sanz, Obtaining more accurate electron density profiles from bending angle with GPS occultation data:

FORMOSAT-3/COSMIC constellation, Advances in Space Research Volume 43, Issue 11, 2 June 2009, Pages 1694-1701.

- [2] Garcia-Fernandez, M. Hernandez-Pajares, M. Juan, J. M. Sanz, J. Performance of the improved Abel transform to estimate electron density profiles from GPS occultation data.GPS Solutions 2005, VOL 9; NUMBER 2, pages 105-110
- [3] Garca-Rigo, A., E. Monte, M. Hernndez-Pajares, J.M. Juan, J. Sanz, A. Krankowski and P. Wielgosz. *Prediction of Global Ionospheric TEC maps: First results on a UPC forecast product*, (Poster). European General Assembly (EGU), April 2009
- [4] Hernndez-Pajares, M., Rius. A., Juan, J. M. i. Madrigal. A. M. (1995): Study of the global. electron content using GPS, EGS Meeting. Hamburg, Germany, 1995
- [5] Hernndez-Pajares, M., J.M. Juan, J.Sanz, and J.G.Sol. Global observation of the ionospheric electronic response to solar events using ground and LEO GPS data, J.Geophys. Res., 103, A9, 20789-20796, 1998
- [6] Hernndez-Pajares, M., J.M. Juan, J. Sanz, New approaches in global ionospheric determination using ground GPS data, J.Atmos. Sol. Terr. Phys., 61, 1237-1247, 1999.
- [7] Hernndez-Pajares, M., J.M. Juan, J. Sanz, Improving the Abel inversion by adding ground GPS data to LEO radio occultations in ionospheric sounding. Geophysical Research Letters, Vol. 27, No. 16, Pages 2473-2476, 2000.
- [8] Juan, J. M., Rius, A., Hernndez-Pajares, M., Sanz, J., A two-layer model of the ionosphere using Global Positioning System data, Geophysical Research Letters, 24, pp. 393-396, 1997, 10.1029/97GL00092.
- [9] Ors, R., Hernndez-Pajares, M., J.M. Juan, J. Sanz, Improvement of global ionospheric VTEC maps by using kriging interpolation technique, Journal of Atmospheric and Solar-Terrestrial Physics, doi:10.1016/j.jastp.2005.07.017, 2005
- [10] R. Orus, L.R. Cander, and M. Hernandez-Pajares. Testing regional vertical total electron content maps over Europe during the 17-21 January 2005 sudden space weather event. Radio Science, 42:3004, May 2007.